CONGRESS HEIGHTS METRO

SOUTHEAST, WASHINGTON, DC

CONSOLIDATED PUD APPLICATION

CLIENT SQUARE 5914, LLC

LAND USE COUNSEL
GOULSTON & STORRS, LLP

ARCHITECT______MAURICE WALTERS ARCHITECT, PC

LANDSCAPE ARCHITECT / CIVIL ENGINEER WILES MENSCH CORPORATION

TRAFFIC CONSULTANT WELLS + ASSOCIATES



PUD SUBMISSION

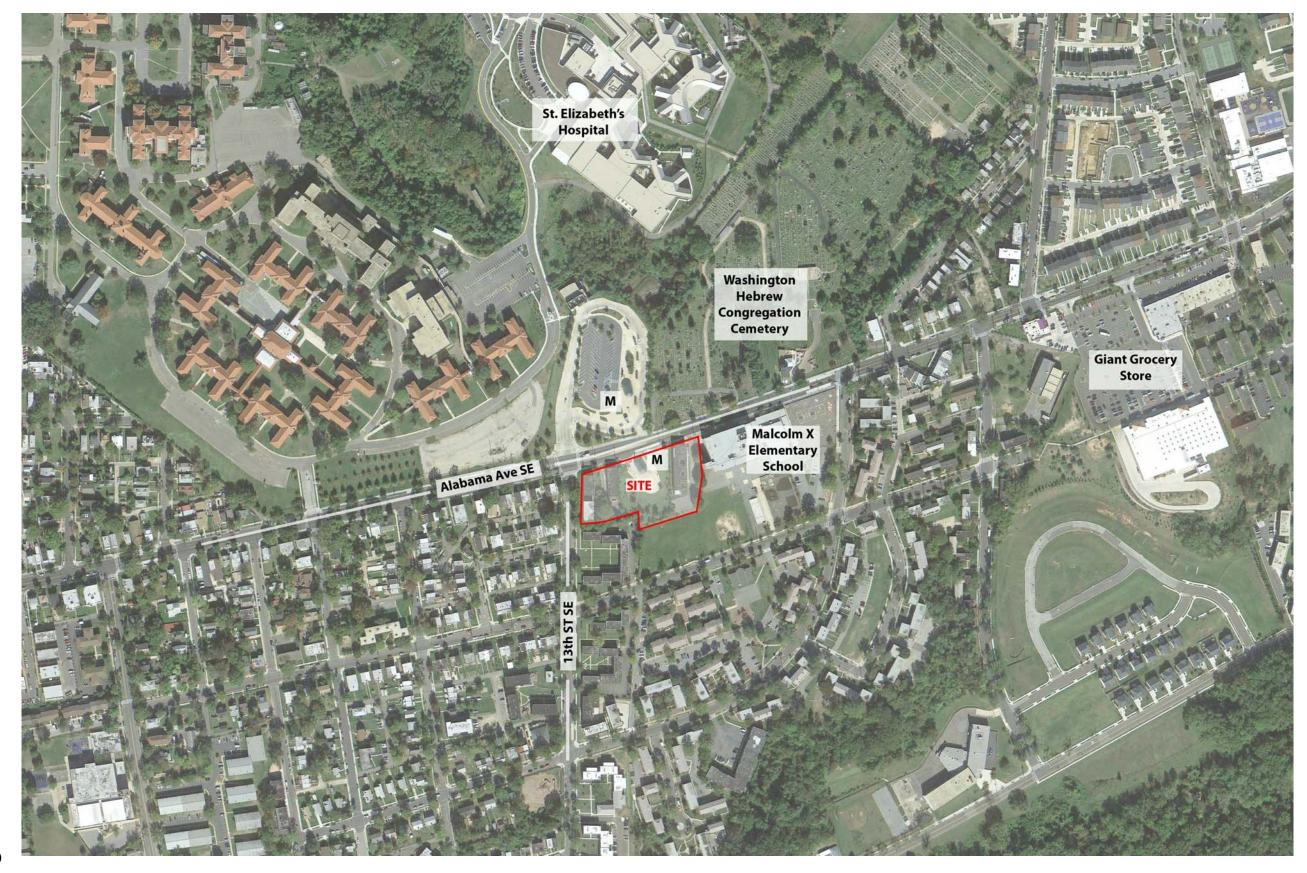
APRIL 25, 2013

PUD RESUBMISSION

JULY 31, 2014

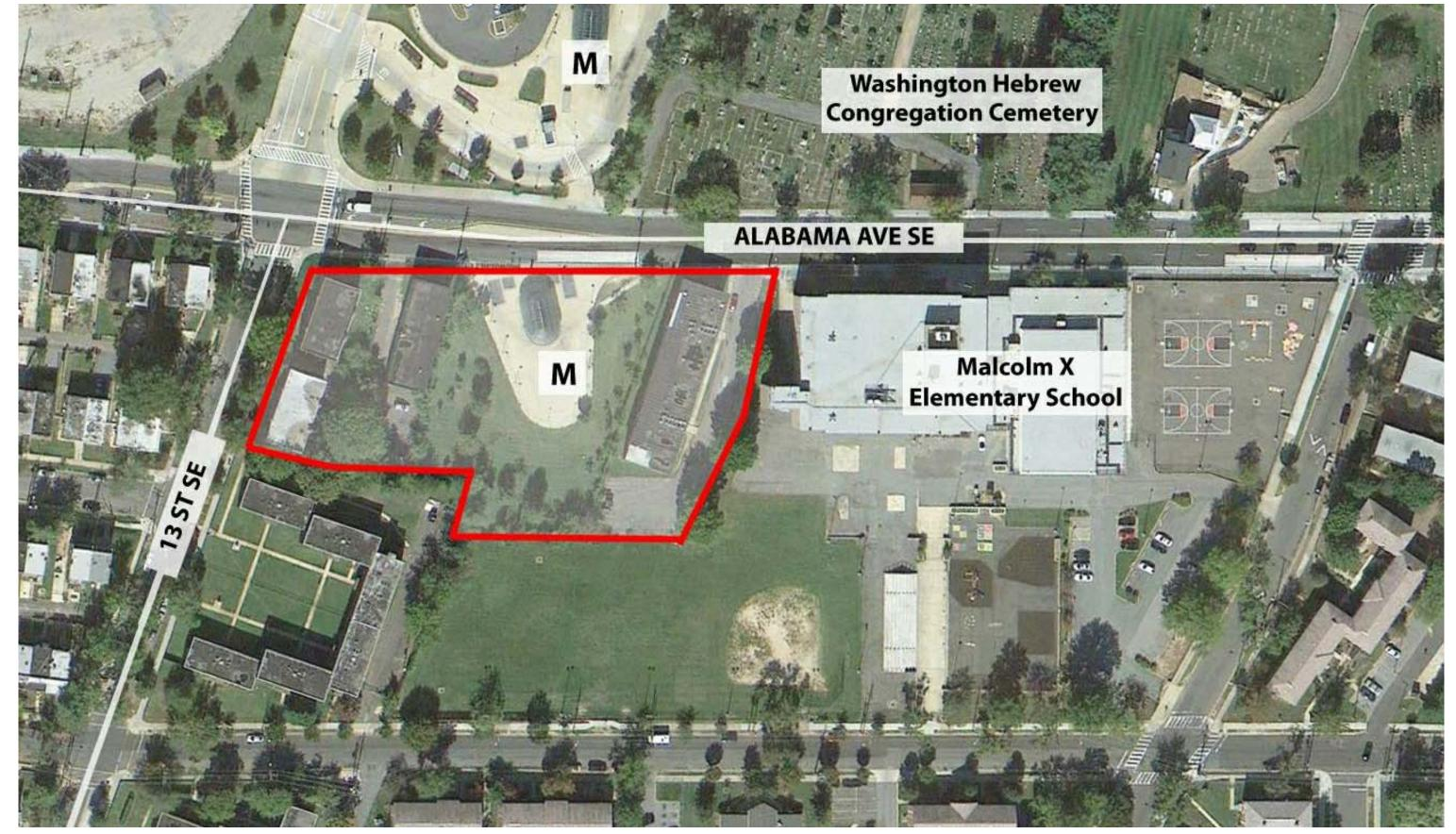
ZONING COMMISSION PUBLIC HEARING

JANUARY 22, 2015



Aerial Map

Congress Heights mauricewalters | architect



Aerial

Congress Heights













Context Photos - St. Elizabeth's Campus

mauricewalters | architect

Square 5914, LLC 0.5



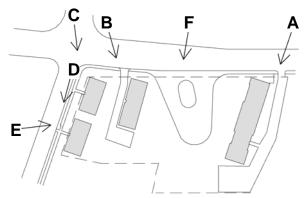












Site Photos

Congress Heights



WASHINGTON HEBREW CONGREGATION CEMETERY



MALCOLM X ELEMENTARY SCHOOL



METRO TRANSPORTATION PARK



ADJACENT PROPERTY (WEST)



ADJACENT PROPERTY (SOUTH)



SHOPS AT PARK VILLAGE

Context Photos

Congress Heights

mauricewalters | architect

Square 5914, LLC 0.7





Rendering - Office from across Alabama

Congress Heights





Metro Plaza - Existing & Proposed

Congress Heights





Perspective View - 13th St. looking north

Congress Heights



View from Southeast (Malcolm X)

Congress Heights



Perspective View - Residential Courtyard

Congress Heights